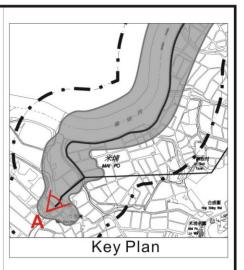


View northeast from Tam Kon Chau village settlement adjacent to existing police check point (representing views from VSR1 Residents of Tam Kon Chau Village Settlement)



# Day 1 of Operational Phase with/without landscape mitigation measures

Given the limitation of land acquisition to minimise impact to village settlement, and clearance requirement adjacent to the boundary fence, police check point and helicopter landing area for security reasons, no new tree planting could be incorporated in this area.





Ch'k'd App

CONSTRUCTION OF A SECONDARY BOUNDARY FENCE AND NEW SECTIONS OF PRIMARY BOUNDARY FENCE AND BOUNDARY PATROL ROAD

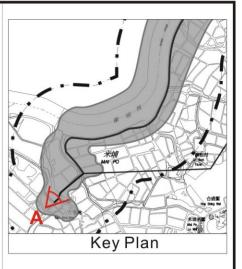
Photomontages - Vantage Point A

JOE N.T.S. Figure 7-9A © COPYRIGHT RESERVED



Year 10 of Operational Phase with adjacent mature tree fully established after pruning for the construction of secondary boundary fence

View northeast from Tam Kon Chau village settlement adjacent to existing police check point (representing views from VSR1 Residents of Tam Kon Chau Village Settlement)



Ch'k'd App



ARCHITECTURAL SERVICES DEPARTMENT

Mott MacDonald

CONSTRUCTION OF A SECONDARY

BOUNDARY FENCE AND NEW SECTIONS OF PRIMARY BOUNDARY FENCE AND BOUNDARY PATROL ROAD

Photomontages - Vantage Point A



© COPYRIGHT RESERVED

Designed	TEAM		Eng.Chk.		
Drawn	JOE		Coordination		
Dwg.Chk.	ELK		Approved	CJF	
Scale		Project	216727		Status
N.T.S		CAD File			
Drawing No					Rev
	Fi	gure 7-9E	3		Α

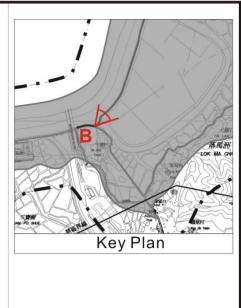


View east from Lok Ma Chau Ha Wan Tsuen in front of existing boundary fence adjacent to Shenzhen River (representing views from VSR4 Residents of Ha Wan Tsuen Village Settlement)



Day 1 of Operation Phase without landscape mitigation measures





Date Drawn Description

A

ARCHITECTURAL SERVICES DEPARTMENT

Mott MacDonald

Not indicational along king Lim
7th Floor
West Wing Office Building
New World Centre
20 Salisbury Road
Hong Kong
Tel 2828 5757
Fax 2827 1823

Ch'k'd App'

CONSTRUCTION OF A SECONDARY
BOUNDARY FENCE AND NEW SECTIONS
OF PRIMARY BOUNDARY FENCE
AND BOUNDARY PATROL ROAD

Title

Photomontages - Vantage Point B

esigned	TEAM		Eng.Chk.		
rawn	JOE		Coordination		
wg.Chk.	ELK		Approved	CJF	
cale		Project 216727 St		Status	
N.T.S.		CAD File	-		
rawing No					Rev

© COPYRIGHT RESERVED

Figure 7-9C



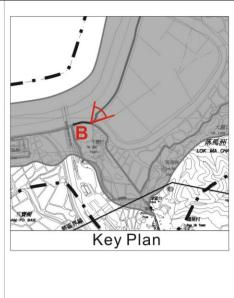


Day 1 of Operational Phase with landscape mitigation measures
View east from Lok Ma Chau Ha Wan Tsuen in front of existing boundary fence adjacent to Shenzhen River (representing views from VSR4 Residents of Ha Wan Tsuen Village Settlement)



Year 10 of Operational Phase with landscape mitigation measures fully established





ARCHITECTURAL SERVICES DEPARTMENT

Mott MacDonald

Ch'k'd App'

CONSTRUCTION OF A SECONDARY BOUNDARY FENCE AND NEW SECTIONS OF PRIMARY BOUNDARY FENCE AND BOUNDARY PATROL ROAD

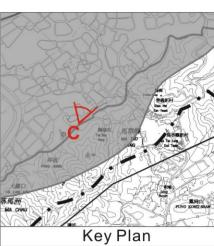
Photomontages - Vantage Point B

awing No		CAD File	-		Rev
ale N.T.S.	Project		216727	Status	
g.Chk.	ELK		Approved	CJF	
awn	JOE		Coordination		
signed	TEAM		Eng.Chk.		

© COPYRIGHT RESERVED

Figure 7-9D





View northwest from existing Border Road adjacent to Tse Koo Hang (representing VSR5 Residents of Lok Ma Chau Village Settlement and VSR6 Residents of Shun Yee San Tsuen Village Settlement)



# Day 1 of Operation Phase

Given the limitation of land acquisition to minimise impact to village settlement no new tree planting could be incorporated.



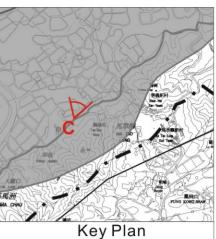
N.T.S. Figure 7-9E

Ch'k'd App

ARCHITECTURAL SERVICES DEPARTMENT

© COPYRIGHT RESERVED





Year 10 of Operation Phase with existing planting further developed after the removal of original boundary fence.

Rev Date Drawn Description Ch'k'd App'd



ARCHITECTURAL SERVICES DEPARTMENT

Mott MacDonald

Mott MacDonald Hang Kong Limite 7th Floor West Wing Office Building New World Centre 20 Salisbury Road Hong Kong Tel 2828 5757

Project

CONSTRUCTION OF A SECONDARY

BOUNDARY FENCE AND NEW SECTIONS

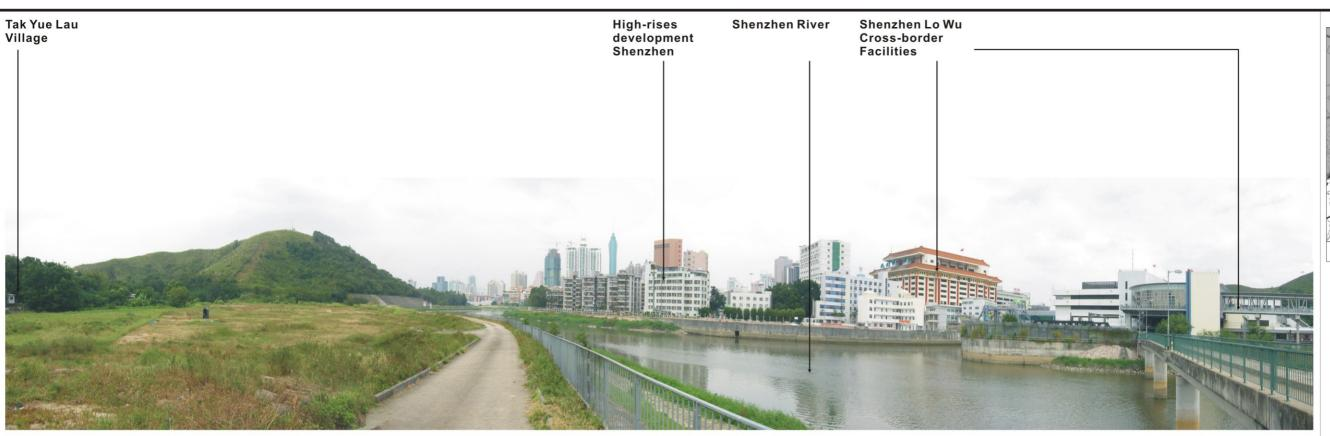
BOUNDARY FENCE AND NEW SECTIONS
OF PRIMARY BOUNDARY FENCE
AND BOUNDARY PATROL ROAD

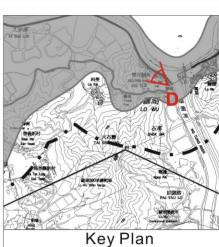
Title

Photomontages - Vantage Point C



signed	TEAM		Eng.Chk.		
awn	JOE		Coordination		
g.Chk.	ELK		Approved	CJF	
ale		Project 216727			Status
N.T.S.		CAD File			
awing No.					Rev





**Existing Condition** 

View northwest along Shenzhen River from police check point at Tak Yue Lau Village (representing views from VSR7 Residents of Tak Yuet Lau Tsuen Village Settlement)



Day 1 of Operation Phase without landscape mitigation measures

Rev Date Drawn Description Ch'k'd App'd



ARCHITECTURAL SERVICES DEPARTMENT



7th Floor
West Wing Office Building
New World Centre
20 Solisbury Road
Hong Kong
Tel 2828 5757
Fax 2827 1823

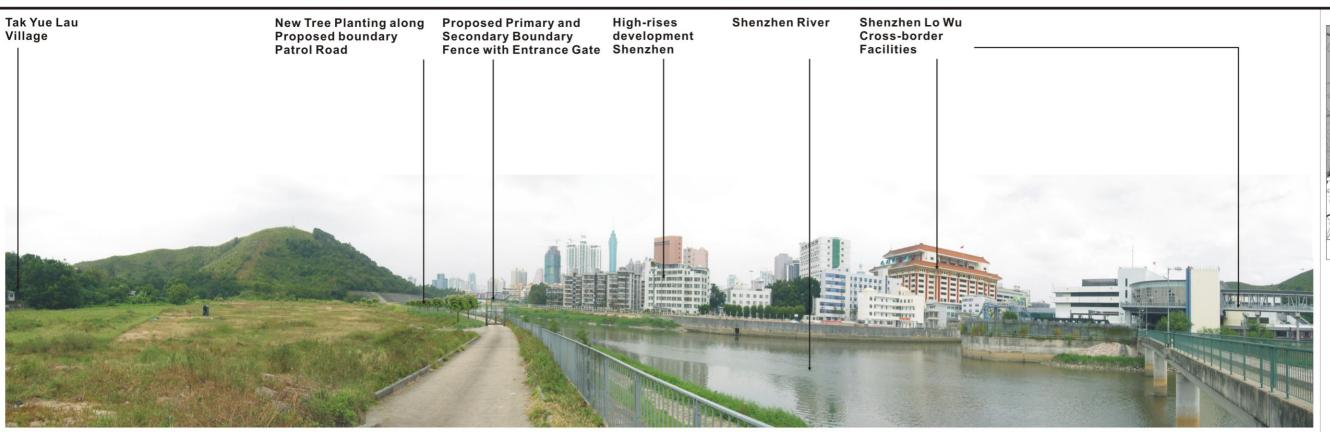
Project
CONSTRUCTION OF A SECONDARY
BOUNDARY FENCE AND NEW SECTIONS
OF PRIMARY BOUNDARY FENCE
AND BOUNDARY PATROL ROAD

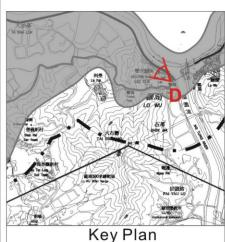
Title

Photomontages - Vantage Point D



Designed	TEAM		Eng.Chk.		
Drawn	JOE		Coordination		
Dwg.Chk.	ELK		Approved	CJF	
Scale		Project	Project 216727		Status
N.T.S.		CAD File			
Drawing No					Rev
Figure 7-9G					Α





Day 1 of Operation Phase with landscape mitigation measures

View northwest along Shenzhen River from police check point at Tak Yue Lau Village (representing views from VSR7 Residents of Tak Yuet Lau Tsuen Village Settlement)



Year 10 of Operation Phase with landscape mitigation measures fully established

Rev Date Drawn Description Ch'k'd App'



ARCHITECTURAL SERVICES DEPARTMENT

Mott MacDonald

West Wing Office Building New World Centre 20 Salisbury Road Hong Kong Tel 2828 5757 Fax 2827 1823 Web www.mottmac.com.hk


CONSTRUCTION OF A SECONDARY
BOUNDARY FENCE AND NEW SECTIONS
OF PRIMARY BOUNDARY FENCE
AND BOUNDARY PATROL ROAD

Title

Photomontages - Vantage Point D



Designed	TEAM		Eng.Chk.		
Drawn	JOE		Coordination		
Dwg.Chk.	ELK		Approved	CJF	
Scale		Project	Project 216727		Status
N.T.S.		CAD File			
Drawing No					Rev
Figure 7-9H					A





View north from MTR Lo Wu Station (representing views from VSR8 Travellers and Staffs at Lo Wo Cross-border Infrastructure Facilities and VSR9 Residents of Lo Wo Village Settlement)



# Day 1 of Operation Phase without landscape mitigation measures

Given the limitation of land acquisition to minimise impact to village settlement, and clearance requirement adjacent to the boundary fence for security reasons, no new tree planting could be incorporated at this area. Therefore Year 10 of Operation Phase will remain the same as above.

ARCHITECTURAL



SERVICES
DEPARTMENT

Mott MacDonald

Tel 2828 5757 Fax 2827 1823 Web www.mottmac.com.hk

Ch'k'd App

CONSTRUCTION OF A SECONDARY
BOUNDARY FENCE AND NEW SECTIONS
OF PRIMARY BOUNDARY FENCE
AND BOUNDARY PATROL ROAD

Title

Photomontages - Vantage Point E


Designed	TEAM		Eng.Chk.		
Drawn	JOE		Coordination		
Dwg.Chk.	ELK		Approved	CJF	
Scale		Project	216727		Status
N.T.S.		CAD File			
Drawing No	C.				Rev







View north from Kaw Liu Village adjacent to existing boundary fence (representing views from VSR12 Residents of Kaw Liu Village Settlement)



## Day 1 of Operation Phase without landscape mitigation measures

Given the limitation of land acquisition to minimise impact to village settlement, and clearance requirement adjacent to the boundary fence for security reasons, no new tree planting could be incorporated at this area. Therefore Year 10 of Operation Phase will remain the same as above.

Rev Date Drawn Description

Client



ARCHITECTURAL SERVICES DEPARTMENT

# Mott MacDonald

Tth Floor
West Wing Office Building
New World Centre
20 Solisbury Road
Hong Kong
Tel 2828 5757
Fax 2827 1823

Ch'k'd App

CONSTRUCTION OF A SECONDARY
BOUNDARY FENCE AND NEW SECTIONS
OF PRIMARY BOUNDARY FENCE
AND BOUNDARY PATROL ROAD

Title

Photomontages - Vantage Point F

Designed	TEAM		Eng.Chk.		
Drawn	JOE		Coordination		
Dwg.Chk.	ELK		Approved	CJF	
Scale		Project 216727			Status
N.T.S		CAD File			
Drawing No.					Rev
	Α				





**Existing Condition** 

View northeast from open field adjacent to Ha Tam Shui Hang Village (representing views from VSR16 Residents of Tam Shui Hang Village Settlement)

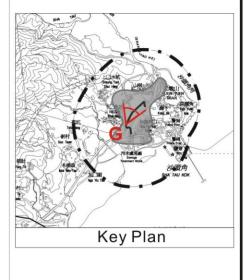


**Day 1 of Operation Phase** 

Given the limitation of land acquisition to minimise impact to village settlement, and clearance requirement adjacent to the boundary fence for security reasons, no new tree planting could be incorporated in this area.



Year 10 of Operational Phase with existing roadside trees fully established







ARCHITECTURAL SERVICES



CONSTRUCTION OF A SECONDARY BOUNDARY FENCE AND NEW SECTIONS OF PRIMARY BOUNDARY FENCE AND BOUNDARY PATROL ROAD

Photomontages - Vantage Point G

N.T.S.		CAD File			
		Project 216727			Status
Dwg.Chk.	ELK		Approved	CJF	
Drawn	JOE		Coordination		
Designed	TEAM		Eng.Chk.		



H AREA RESPONSIBLE ON THE PARTY OF THE PAR

Existing Condition

View northwest from Shenzhen River Delta at Lok Ma Chau



Day 1 of Operation Phase without landscape mitigation measures



Rev Date Drawn Description Ch'k'd App'd

ARCHITECTURAL SERVICES DEPARTMENT

Mott

Tel 2828 5757 Fax 2827 1823 Web www.mattcannell.com.

CONSTRUCTION OF A SECONDARY
BOUNDARY FENCE AND NEW SECTIONS
OF PRIMARY BOUNDARY FENCE
AND BOUNDARY PATROL ROAD

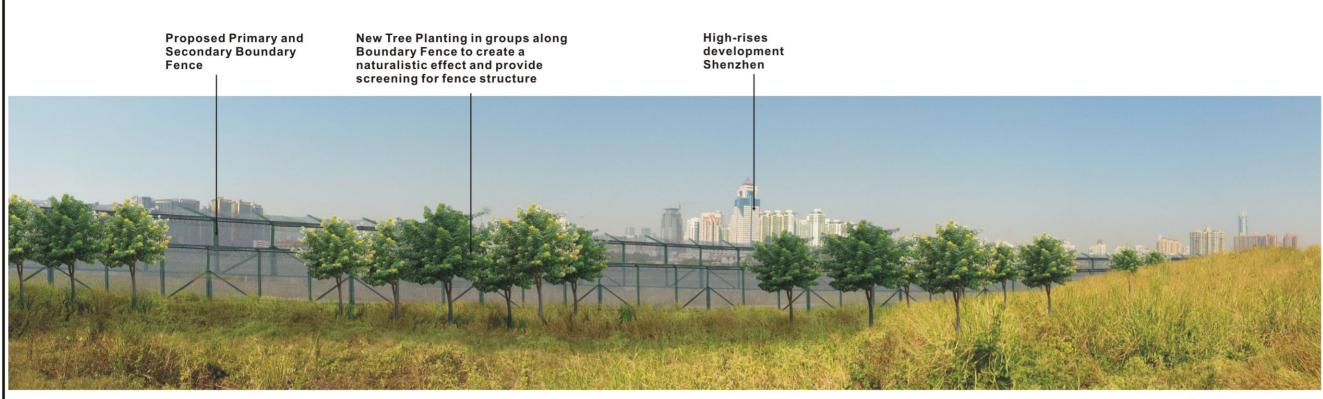
Photomontages - Vantage Point H

N.T.S.  Drawing No.		CAD File			Rev
		Project			Status
Dwg.Chk.	ELK		Approved	CJF	
Drawn	JOE		Coordination		
Designed	TEAM		Eng.Chk.		

This document should not be relied on or used in circumstances other than those for which it was originally prepared and for which Mott MacDonald Hong Kong Limited via

© COPYRIGHT RESERVED

Figure 7-9L



Day 1 of Operation Phase with landscape mitigation measures
View northwest from Shenzhen River Delta at Lok Ma Chau

New Tree Planting in groups along Boundary Fence to create a naturalistic effect and provide screening for fence structure

Proposed Primary and Secondary Boundary Fence



Year 10 of Operation Phase with landscape mitigation measures fully established



CONSTRUCTION OF A SECONDARY BOUNDARY FENCE AND NEW SECTIONS OF PRIMARY BOUNDARY FENCE AND BOUNDARY PATROL ROAD

Mott Connell

Photomontages - Vantage Point H

Cb'k'd App'd

ARCHITECTURAL SERVICES DEPARTMENT

Key Plan

N.T.S.		CAD File			Pev
		Project			Status
Dwg.Chk.	ELK		Approved	CJF	
Drawn	JOE		Coordination		
Designed	TEAM		Eng.Chk.		

© COPYRIGHT RESERVED

Figure 7-9M